FOR SALE

\$450,000 3900 Block Green Valley Road, Ijamsville, MD 21754





Commercially Zoned Land Green Valley, Maryland

This 2.84 acre vacant lot with General Commercial zoning has great potential. The property features 350' of frontage on Green Valley Road (MD Rt. 75) and is located less than 1/4 mile from Fingerboard Road (MD Rt 80).

General Commercial zoning allows a wide variety of retail, business, personal service, automobile and animal care uses including: garden center and plant nursery; landscape contractor; electrical, plumbing and HVAC contractors; professional offices; self storage and/or warehouses; automobile sales, repair and service; liquor stores etc.

Property Details

Address:	Green Valley Road, Ijamsville, MD 21754
Legal:	Liber 1656 Folio 1137 Frederick County Tax Map 97, Parcel 221
Zoning:	Frederick County: GC —The General Commercial District is intended to provide general retail commercial and business services. The general commercial district will be located on roads with a minimum classification of collectors as designated by the Comprehensive Development Plan.
Lot Size:	2.8417 Acres
Road Frontage:	Approximately 350 fee on Maryland Route 75, Green Valley Road. Access provided by an existing common entrance with the adjoining SunTrust BB&T Bank Property. Right of Way and Easement recorded in the Land Records of Frederick County in Liber 1656, Folio 1133
Utilities:	Conventional septic area with capacity for 2,397 gallons per day Existing well
Contact:	David Wilkinson Office: 301-698-9696 ext. 203 Mobile: 301-748-5670 Email: dave@macroltd.com

LOCATION MAP


COMMERCIAL LAND FOR SALE GREEN VALLEY ROAD





PLAT COMMERCIAL LAND FOR SALE GREEN VALLEY ROAD






Disclaimer: Information obtained from sources deemed to be reliable. However, we make no guarantee, warranty or representation. Information, prices, and other data may change without notice.

Photos

COMMERCIAL LAND FOR SALE GREEN VALLEY ROAD





VIEW OF PROPERTY LOOKING SOUTH



EXISTING COMMON ENTRANCE FROM GREEN VALLEY RD

DEMOGRAPHICS

COMMERCIAL LAND FOR SALE GREEN VALLEY ROAD

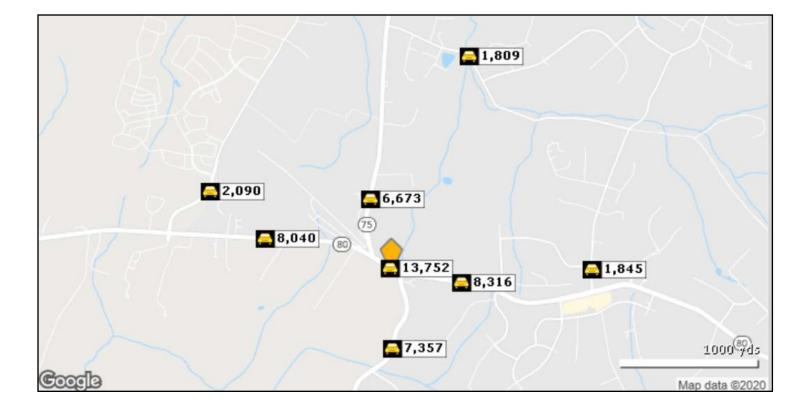


Radius	1 Mile		3 Mile		5 Mile	
Population						
2025 Projection	1,613		15,227		45,423	
2020 Estimate	1,511		14,257		42,478	
2010 Census	1,289		12,059		35,251	
Growth 2020 - 2025	6.75%		6.80%		6.93%	
Growth 2010 - 2020	17.22%		18.23%		20.50%	
2020 Population by Hispanic Origin	100		798		3,622	
2020 Population	1,511		14,257		42,478	
White	1,431	94.71%	13,192	92.53%	35,611	83.83%
Black	23	1.52%	312	2.19%	2,256	5.31%
Am. Indian & Alaskan	3	0.20%	42	0.29%	130	0.31%
Asian	22	1.46%	357	2.50%	3,218	7.58%
Hawaiian & Pacific Island	0	0.00%	9	0.06%	18	0.04%
Other	32	2.12%	344	2.41%	1,244	2.93%
U.S. Armed Forces	0		23		51	
Households						
2025 Projection	550		5,225		14,987	
2020 Estimate	513		4,882		13,993	
2010 Census	433		4,095		11,553	
Growth 2020 - 2025	7.21%		7.03%		7.10%	
Growth 2010 - 2020	18.48%		19.22%		21.12%	
Owner Occupied	490	95.52%	4,625	94.74%	13,019	93.04%
Renter Occupied	23	4.48%	258	5.28%	974	6.96%
2020 Households by HH Income	511		4,883		13,992	
Income: <\$25,000	14	2.74%	133	2.72%	555	
Income: \$25,000 - \$50,000		16.24%	406		1,066	
Income: \$50,000 - \$75,000		11.74%	482	9.87%	1,195	
Income: \$75,000 - \$100,000		12.33%		11.94%		10.86%
Income: \$100,000 - \$125,000		15.26%		14.58%		14.18%
Income: \$125,000 - \$150,000	70	13.70%		12.00%		10.99%
Income: \$150,000 - \$200,000	92	18.00%		21.97%	2,993	21.39%
Income: \$200,000+	51	9.98%	908	18.60%	3,142	22.46%
2020 Avg Household Income	\$123,371		\$149,244		\$156,506	
2020 Med Household Income	\$111.378		\$130.354		\$136.004	

TRAFFIC COUNT

COMMERCIAL LAND FOR SALE GREEN VALLEY ROAD





	Street	Cross Street	Cross Str Dist	Count Year	Avg Daily Volume	Volume Type	Miles from Subject Prop
1	Fingerboard Rd	Green Valley Rd	0.05 SE	2018	13,752	MPSI	.04
2	Green Valley Rd	Lawson Rd	0.13 SW	2018	7,357	MPSI	.30
3	Fingerboard Rd	Green Valley Rd	0.26 W	2018	8,316	MPSI	.30
4	Green Valley Rd	Nevets PI	0.10 N	2018	6,673	MPSI	.33
5	Fingerboard Rd	Windy Hill Dr	0.16 W	2018	8,040	MPSI	.55
6	Ed McClain Rd	Fingerboard Rd	0.21 SW	2018	2,090	MPSI	.83
7	Lynn Burke Rd	Thomas Spring Rd	0.02 N	2018	1,845	MPSI	.85
8	Weller Rd	Weller Hill Dr	0.12 SE	2018	1,809	MPSI	.98





Frederick County Zoning – General Commercial District (GC)

The General Commercial District is intended to provide general retail commercial and business services. The general commercial district will be located on roads with a minimum classification of collectors as designated by the Comprehensive Development Plan.

Possible usage under zoning (permitted and some permitted use subject to site dev. plan approval) includes, but not limited to:

- Agricultural Activities
- Apiary
- Agritourism Enterprise
- Nursery Retail and/or Wholesale
- Limited/Commercial Roadside Stand
- Forestry
- Caretaker Residence in Conjunction with a Permitted Use
- Bed and Breakfast
- Motel, Hotel
- Antique, Artisan and Craft Shops
- Apparel Store
- Appliance Sales and Service
- Auction House
- Food Stores
- Boats, Sales and Service
- Book and Magazine
- Camera
- Convenience Stores
- Department Store or Variety Store
- Farm Equipment Sales or Service
- Florist
- Furniture Repair
- Shopping Center
- Gift/Souvenir
- Hardware/Garden Center
- Hobby Shop
- Horse Tack and Saddlery Shop
- Household Furnishing
- Jewelry

- Lumber Yard
- Mobile Home Sales
- Music and Record Shops
- Office Equipment
- Paint Store
- Pet Store
- Pet Training/Day Care/Grooming Facility
- Pharmacy
- Radio and TV Sales and Service
- Shoe Store
- Sporting Goods
- Stone Monument Sales/Processing
- Tobacco Store
- Toy Store
- Liquor Store
- Advertising Agency
- Bank or Savings and Loan
- Broadcasting Studio
- Communication Towers
- Barber and Beauty Shops
- Bus Depot
- Carpentry, Electrical, Plumbing, Welding, Printing, Upholstering
- Contractors, Fencing, Pool, Siding
- Commercial School or Education Program
- Dance or Music Studio
- Dry Cleaning and Laundromat
- Funeral Home
- (Continued Next Page)

ZONING—CONTINUED

COMMERCIAL LAND FOR SALE GREEN VALLEY ROAD



- Landscape Contractor
- Medical Clinic
- Office Business
- Office Professional
- Pawn Shop
- Photography Studio
- Restaurant
- Agricultural Products Processing
- Bottling Plant
- Carpet or Rug Cleaning
- Laboratory Research, Experimental or Testing
- Self-Storage Units
- Stone Monument Processing
- Wholesaling and/or Warehouse
- Automobile Part Sales and Installation
- Automobile Filling and Service Station
- Carwash
- Automobile Repair or Service Shop
- Automobile Sales and Service Center
- School Bus Parking
- Recreational Vehicle Storage Facility
- Animal Hospital or Veterinary Clinic
- Kennel
- Auction Sales Animals
- Bowling Alley

- Race Tracks
- Health club, Fitness Center, Vocational Training Facility
- Tennis Club
- Skating Rink
- Swimming Pool, Commercial
- Theater, Drive-In or Outdoor Stage
- Theater, Indoor
- Zoo/Botanical Garden/Arboretum
- Museums / Gallery
- Night Club, Tavern, Lounge
- Outdoor Sports Recreation Facility
- Indoor Sports Recreation Facility
- Fairground
- Child Care Center/Nursery School
- Civic Community Center
- Civic Service Clubs
- Comprehensive Physical Rehabilitation Facility
- Hospital
- Assisted Living Facility
- Place of Worship
- Community Fire and Rescue Service
- Arena or Stadium
- College or University
- Nongovernmental Utility
- And more...